



Prime Location on the SWC of I-29 & NW 72nd Street

RADIUS RING DEMOGRAPHICS

	1 mile	3 miles	5 miles
Estimated Population	9,549	64,534	120,021
Avg. Household Income	\$114,739	\$123,295	\$111,897

DRIVE TIME DEMOGRAPHICS

	5 min	10 min	15 min
Estimated Population	24,596	102,046	227,360
Avg. Household Income	\$108,304	\$108,511	\$99,400

CLICK HERE TO VIEW MORE

LISTING INFORMATION

- Located off the diamond interchange just south of Barry Road on I-29
- 84,180 SF anchor space in 104,490 SF shopping center on 12+ acres, space can be divided
- Great access and visibility and signage to I-29
- Small Shops also available For Lease
- Potential pad sites for lease or build-to-suit
- Intersection carries over 93,000 cars per day

For More Information Contact:Exclusive AgentsDAVID BLOCK | 816.412.7400 | dblock@blockandco.comALEX BLOCK | 816.412.7373 | ablock@blockandco.comMAX KOSOGLAD | 816.412.7363 | mkosoglad@blockandco.com





ADDITIONAL PROPERTY PHOTOS



Small Shop Space also available for lease by Block & Company

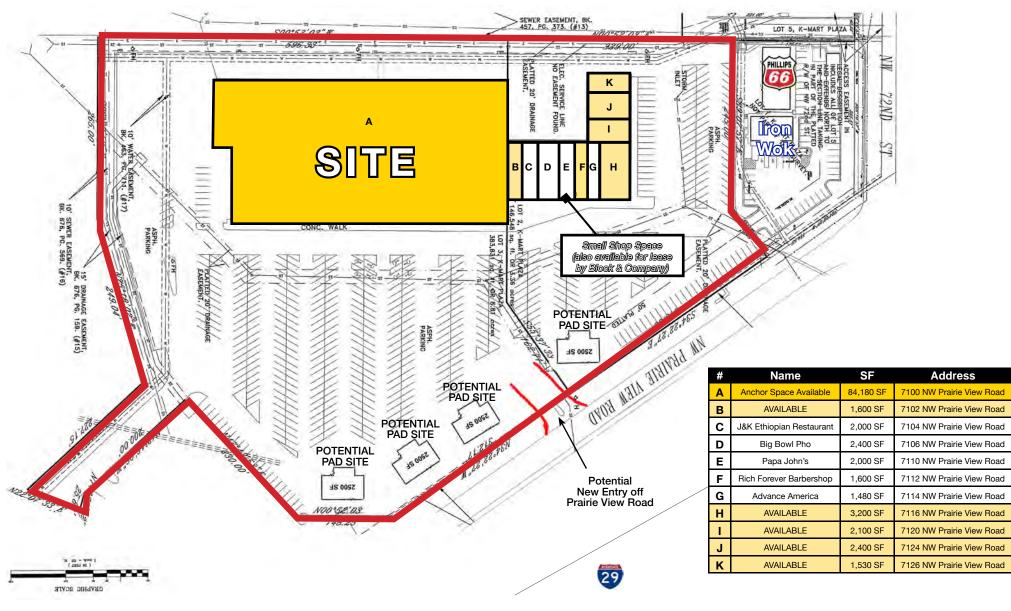








SURVEY WITH POTENTIAL PAD SITES







PROPOSED CONCEPTUAL PLAN =



3D Model Imagery



KC Grand Central Station

Block & Company, Inc., Realtors | 605 W. 47th Street, Ste. 200, Kansas City, MO 64112 | 816.753.6000 | www.blockandco.com



egarding property for sale or lease is from sources deemed reliable, but no waranty or representation is made as to the accuracy thereof and the same is subject to errors, ornissions, changes of prices, rental or other conditions, prior sale or lease or withdrawal without notice.



PROPOSED CONCEPTUAL PLAN



Site Plan

KC Grand Central Station



Block & Company, Inc., Realtors | 605 W. 47th Street, Ste. 200, Kansas City, MO 64112 | 816.753.6000 | www.blockandco.com



regarding property for sale or lease is from sources deemed reliable, but no warranty or representation is made as to the accuracy thereof and the same is subject to errors, ornissions, changes of prices, rental or other conditions, prior sale or lease or withdrawal without notice.



AERIAL DRONE PHOTO =







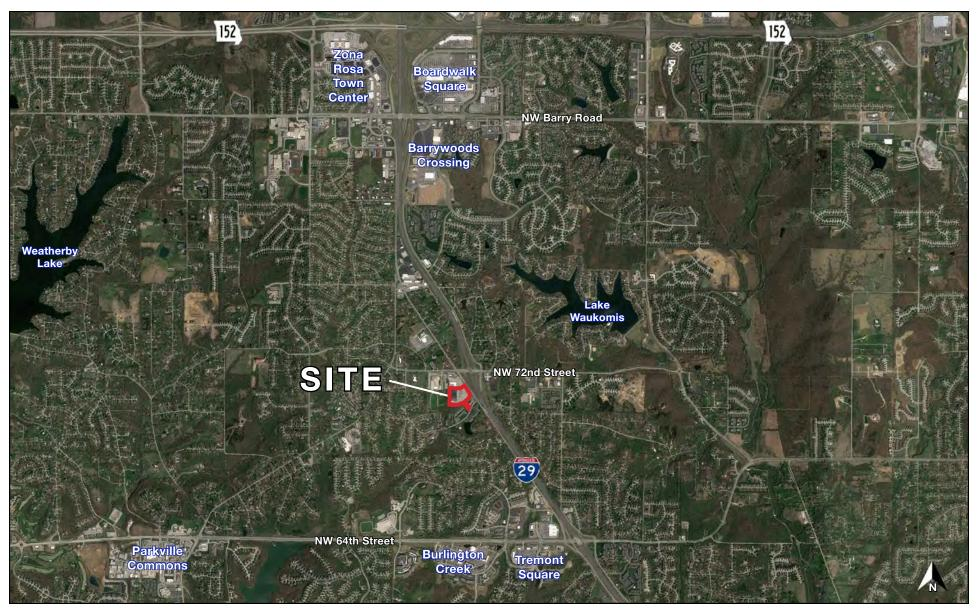
AERIAL







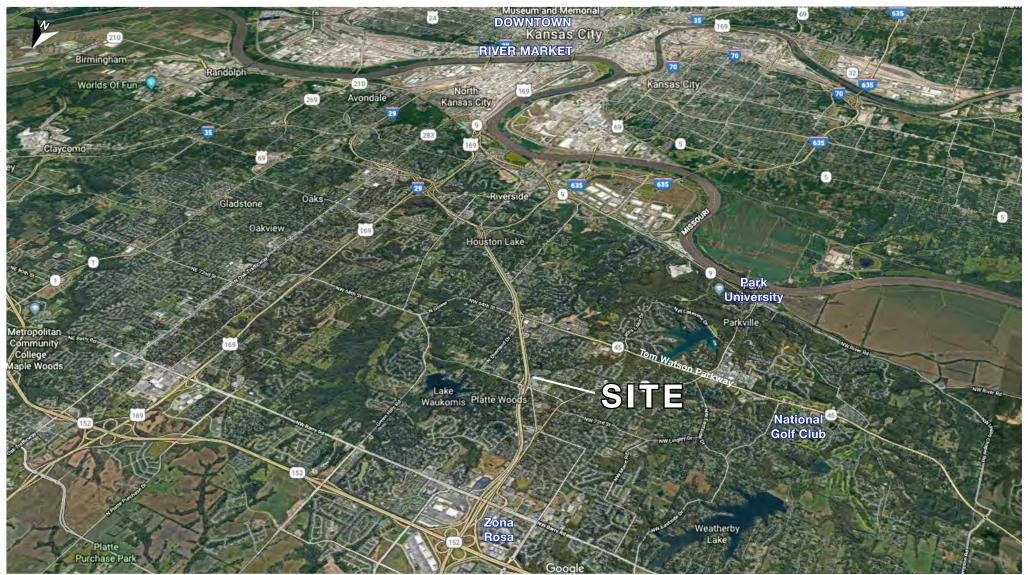
AERIAL

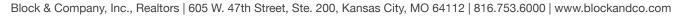






AERIAL



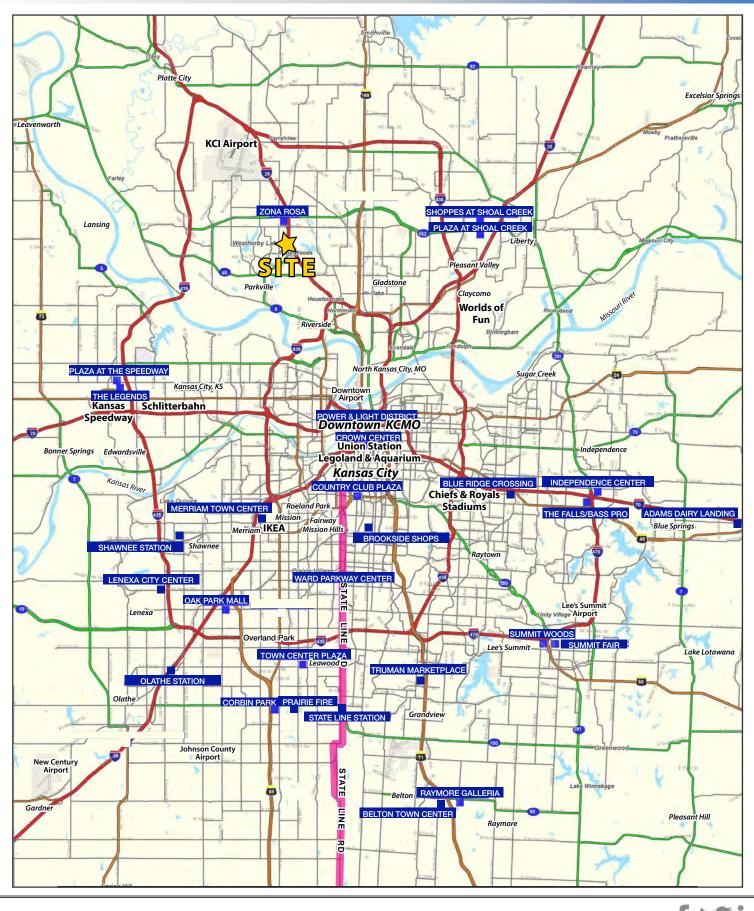






Former Kmart For Lease | NEW LISTING! Prairie View SC | 84,180 SF Anchor Space

I-29 & NW 72nd Street (SWC), Kansas City, MO

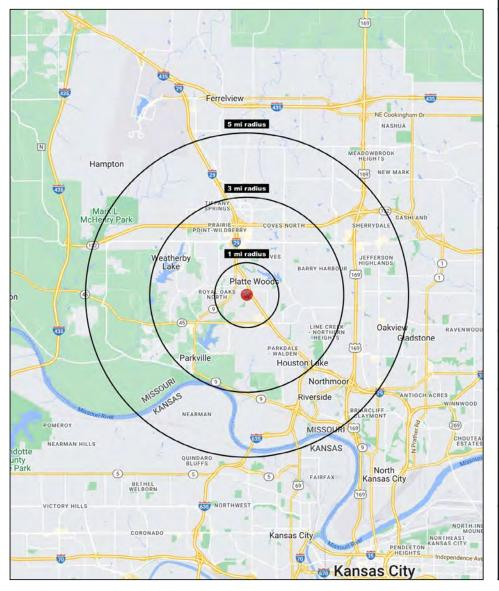


Block & Company, Inc., Realtors | 605 W. 47th Street, Ste. 200, Kansas City, MO 64112 | 816.753.6000 | www.blockandco.com

All information furnished regarding property for sale or lease is from sources deemed reliable, but no warranty or representation is made as to the accuracy thereof and the same is subject to errors, ornissions, changes of prices, rental or other conditions, prior sale or lease or withdrawal without



1-3-5 MILE RADIUS RING MAP & DEMOS



7100 NW Prairie View Road	1 mi	3 mi	5 mi
Kansas City, MO 64151	radius	radius	radius
Population			
2024 Estimated Population	9,549	64,534	120,021
2029 Projected Population	9,989	68,408	127,926
2020 Census Population	9,216	62,027	115,381
2010 Census Population	8,333	52,832	97,648
Projected Annual Growth 2024 to 2029	0.9%	1.2%	1.3%
Historical Annual Growth 2010 to 2024	1.0%	1.6%	1.6%
2024 Median Age	39.1	37.6	36.8
Households			
2024 Estimated Households	4,204	27,441	51,481
2029 Projected Households	4,453	29,594	55,821
2020 Census Households	3,977	25,261	47,431
2010 Census Households	3,653	21,984	40,603
Projected Annual Growth 2024 to 2029	1.2%	1.6%	1.7%
Historical Annual Growth 2010 to 2024	1.1%	1.8%	1.9%
Race and Ethnicity			
2024 Estimated White	80.1%	80.7%	80.9%
2024 Estimated Black or African American	9.3%	8.8%	8.3%
2024 Estimated Asian or Pacific Islander	3.6%	3.3%	3.1%
2024 Estimated American Indian or Native Alaskan	0.4%	0.3%	0.3%
2024 Estimated Other Races	6.6%	6.9%	7.3%
2024 Estimated Hispanic	6.5%	6.5%	6.9%
Income			
2024 Estimated Average Household Income	\$114,739	\$123,295	\$111,897
2024 Estimated Median Household Income	\$92,615	\$100,931	\$92,076
2024 Estimated Per Capita Income	\$50,557	\$52,501	\$48,046
Education (Age 25+)			
2024 Estimated Elementary (Grade Level 0 to 8)	1.3%	1.1%	1.4%
2024 Estimated Some High School (Grade Level 9 to 11)	1.9%	2.6%	3.1%
2024 Estimated High School Graduate	20.0%	18.7%	21.5%
2024 Estimated Some College	24.8%	22.6%	22.5%
2024 Estimated Associates Degree Only	9.1%	8.4%	8.5%
2024 Estimated Bachelors Degree Only	28.1%	29.0%	27.2%
2024 Estimated Graduate Degree	14.7%	17.5%	15.8%
Business			
2024 Estimated Total Businesses	324	1,916	4,240
2024 Estimated Total Employees	1,951	18,348	47,908
2024 Estimated Employee Population per Business	6.0	9.6	11.3
2024 Estimated Residential Population per Business	29.5	33.7	28.3

Block & Company, Inc., Realtors | 605 W. 47th Street, Ste. 200, Kansas City, MO 64112 | 816.753.6000 | www.blockandco.com



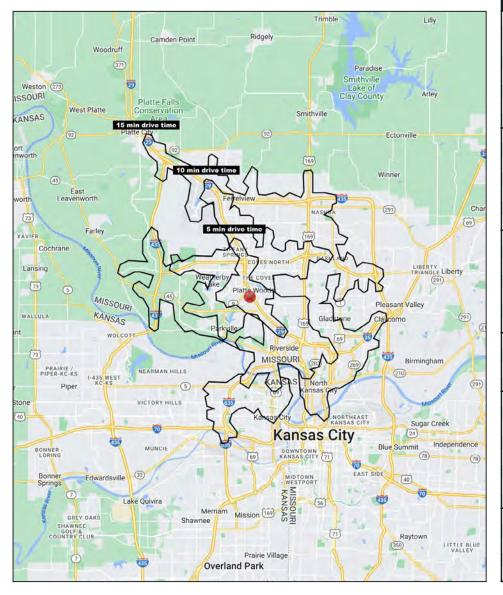
for sale or lease is from sources deemed reliable, but no warranty or representation is made as to the accuracy thereof and the same is subject to errors, ornissions, changes of prices, rental or other conditions, prior sale or lease or withdrawal without notice.



All information furnished regarding

KC Grand Central Station | Former Kmart | NEW LISTING! I-29 Full Diamond Interchange | I-29 & NW 72nd Street (SWC) 84,180 SF Anchor Space | 7100 NW Prairie View Road, Kansas City, MO

5-10-15 MINUTE DRIVE TIME MAP & DEMOS



7100 NW Prairie View Road	5 min	10 min	15 min
Kansas City, MO 64151	drive time	drive time	drive time
Population			
2024 Estimated Population	24,596	102,046	227,360
2029 Projected Population	25,881	108,744	237,915
2020 Census Population	23,878	97,752	218,750
2010 Census Population	21,019	81,485	189,756
Projected Annual Growth 2024 to 2029	1.0%	1.3%	0.9%
Historical Annual Growth 2010 to 2024	1.2%	1.8%	1.4%
2024 Median Age	37.2	36.3	36.4
Households			
2024 Estimated Households	10,764	44,219	95,879
2029 Projected Households	11,501	47,964	102,131
2020 Census Households	10,020	40,547	89,376
2010 Census Households	8,959	34,276	78,054
Projected Annual Growth 2024 to 2029	1.4%	1.7%	1.3%
Historical Annual Growth 2010 to 2024	1.4%	2.1%	1.6%
Race and Ethnicity			
2024 Estimated White	80.1%	80.5%	76.6%
2024 Estimated Black or African American	9.2%	8.5%	9.7%
2024 Estimated Asian or Pacific Islander	3.7%	3.2%	3.3%
2024 Estimated American Indian or Native Alaskan	0.3%	0.3%	0.4%
2024 Estimated Other Races	6.7%	7.5%	10.0%
2024 Estimated Hispanic	6.6%	6.8%	10.0%
Income			
2024 Estimated Average Household Income	\$108,304	\$108,511	\$99,400
2024 Estimated Median Household Income	\$90,182	\$90,697	\$81,816
2024 Estimated Per Capita Income	\$47,437	\$47,080	\$41,997
Education (Age 25+)			
2024 Estimated Elementary (Grade Level 0 to 8)	1.3%	1.8%	2.9%
2024 Estimated Some High School (Grade Level 9 to 11)	2.7%	3.3%	4.7%
2024 Estimated High School Graduate	20.4%	20.4%	24.4%
2024 Estimated Some College	24.6%	22.4%	22.5%
2024 Estimated Associates Degree Only	9.1%	8.6%	8.9%
2024 Estimated Bachelors Degree Only	26.7%	27.5%	23.9%
2024 Estimated Graduate Degree	15.2%	16.0%	12.8%
Business			
2024 Estimated Total Businesses	1,162	3,797	7,961
2024 Estimated Total Employees	10,525	48,099	99,500
2024 Estimated Employee Population per Business	9.1	12.7	12.5
2024 Estimated Residential Population per Business	21.2	26.9	28.6

Block & Company, Inc., Realtors | 605 W. 47th Street, Ste. 200, Kansas City, MO 64112 | 816.753.6000 | www.blockandco.com



lease